MAIN AVENUE

PUBLIC INFORMATION CENTER MEETING #1

Passaic, NJ

January 28, 2020

For more information, please visit the website at MainAvePassaic.com















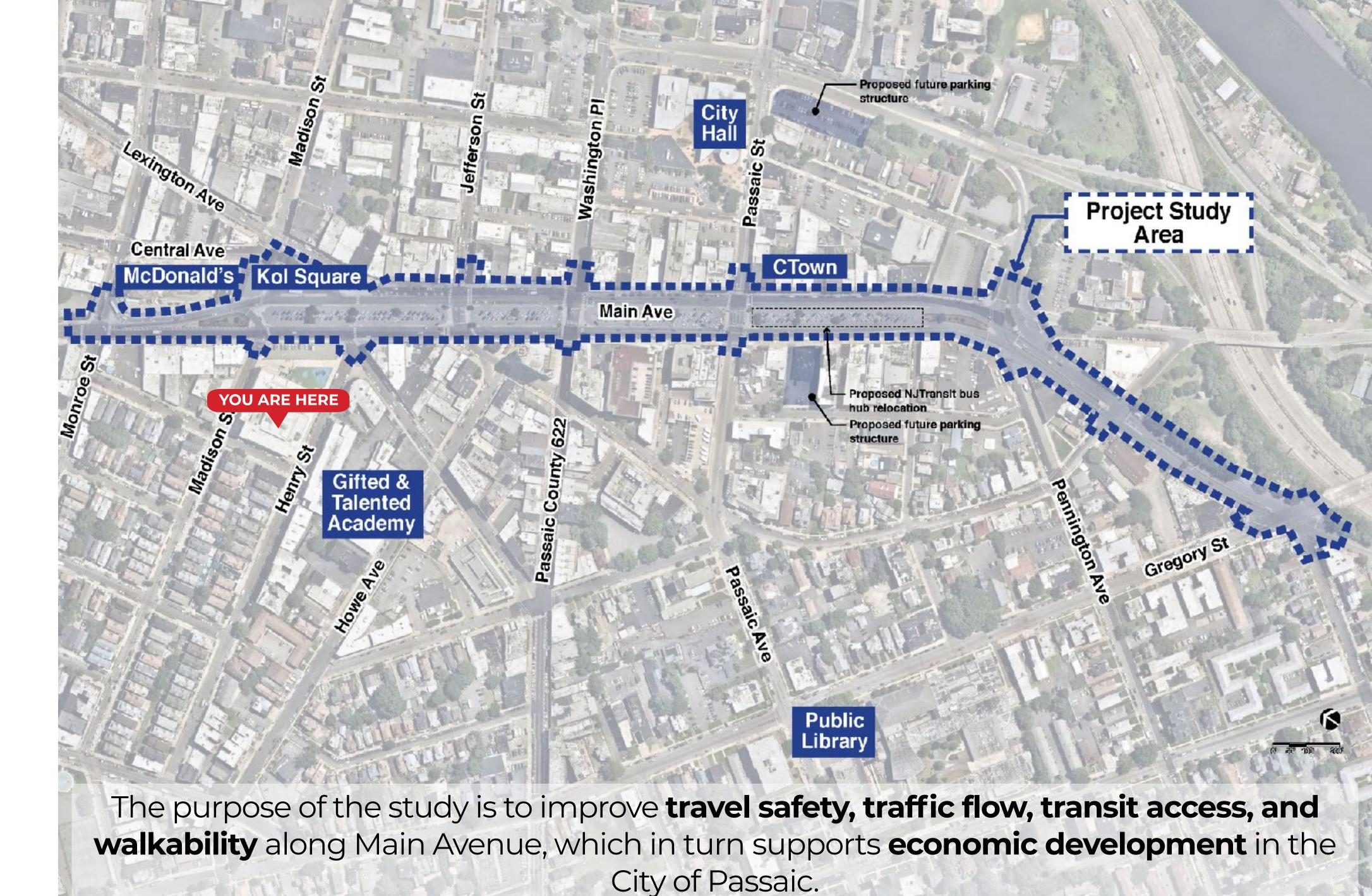


MAIN AVENUE

Project Overview

MAIN AVE **PIC**





INTRODUCTION

Project Overview

MAIN AVE
PIC

PASSAIC, NJ



Project Schedule

Data collection	Spring - Winter 2019	
Local Officials Meeting #1	October 2019	
Pedestrian Road Safety Audit #1	November 2019	
Stakeholder Meeting #1	December 2019	
Pedestrian Road Safety Audit #2	December 2019	
Public Outreach	Ongoing throughout study	
Purpose and Need Statement	January 2020	
Alternatives Analysis	January - July 2020	
Alternatives Analysis Selection of Preliminary Preferred Alternative		

INTRODUCTION

Project Overview

MAIN AVE **PIC**

PASSAIC, NJ



Local Project Capital Delivery

Local Concept Development	Preliminary Engineering	Final Design	Construction
 Data Collection & Environmental Screening Report Initial Public Outreach Purpose & Need Statement NEPA Classification Concept Development Report Design Communications Report 	 Approved Design Exception Report Cost Estimates Continue Public Outreach Approved Environmental Document Approved Project Plan Preliminary Engineering Report Updated Design Communications Report 	 Construction Contract Docs & PS&E Package Continue Public Outreach Environmental Reevaluations Environmental Permits ROW Acquisition Update Design Communications Report 	 Completed Construction Continue Public Outreach As-Built Update & Finalize Design Communication Report Close-Out Document
Approximately 2 Years	Approximately 2 Years	Approximately 2 Years	Design Dependent

INTRODUCTION

Public Information Center Meeting

Today's Objectives

- 1. Learn what you love about Main Ave
- 2. Identify elements of Main Avenue that present concerns
- 3. Work together to find ways to address them

MAIN AVE **PIC**



Making up over 30% of a city's public space, streets should do more than just move vehicles. Our streets should be safe and enjoyable for everyone whether driving, walking, riding their bicycle, pushing a stroller or moving around in a wheelchair. Our streets should reflect the unique culture of a place and be constructed of quality materials built to last.



Functionality and Safety

Arts and Culture Environment Functionality Environment Functionality Environment Functionality Functio

Allen & Pike St. New York, NY

MAIN AVE **PIC**

PASSAIC, NJ





Source: NACTO

Allen & Pike St. New York, NY








Allen & Pike St. New York, NY







Allen & Pike St. New York, NY







Allen & Pike St. New York, NY







Allen & Pike St. New York, NY

MAIN AVE
PIC





Allen & Pike St. New York, NY







Allen & Pike St. New York, NY







South Park
St.
Montclair,
NJ








South Park St. Montclair, NJ










South Park
St.
Montclair,
NJ








South Park
St.
Montclair,
NJ







South Park
St.
Montclair,
NJ







South Park
St.
Montclair,
NJ







Magnificent
Mile
Chicago, IL








Magnificent
Mile
Chicago, IL







Magnificent
Mile
Chicago, IL





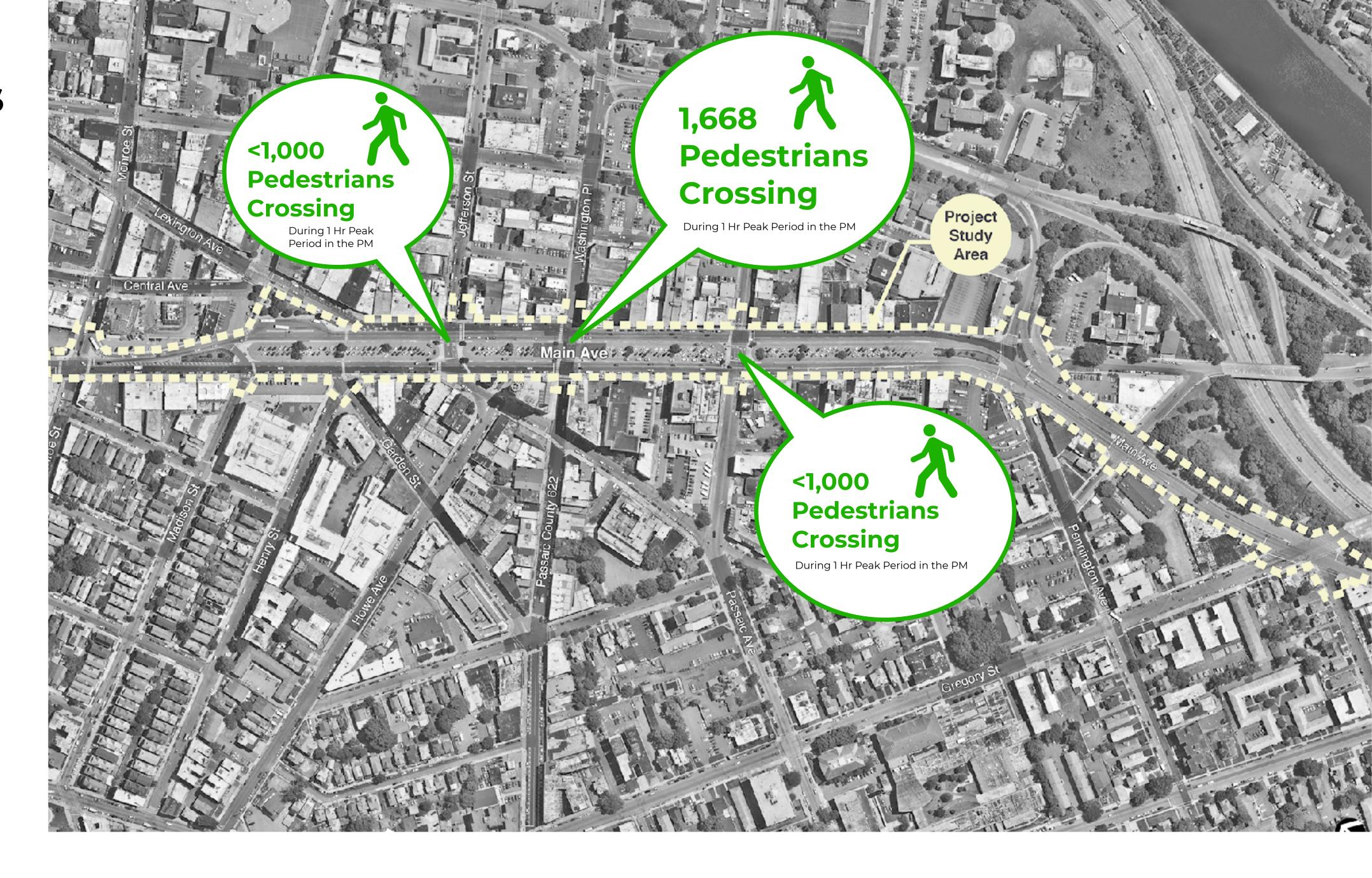


The following information and images show the condition that Main Avenue is in today and why this project is so important. Main Avenue is bustling with people walking along and crossing the street to shop, get home or to school as well as to access public transportation. This high volume of pedestrians and the configuration of the road has led to a high number of crashes.

Pedestrian Volume



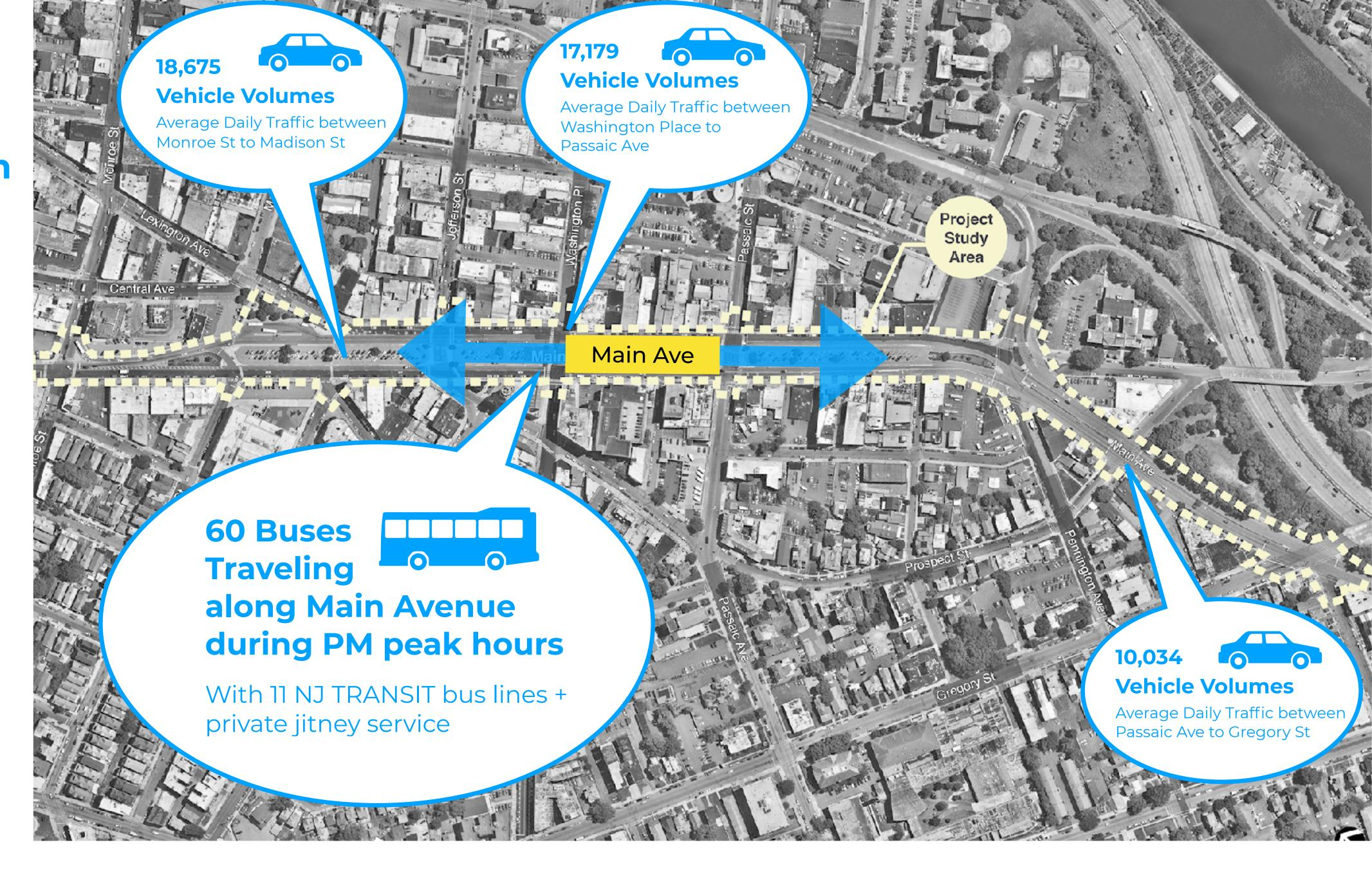




Transportation Volume



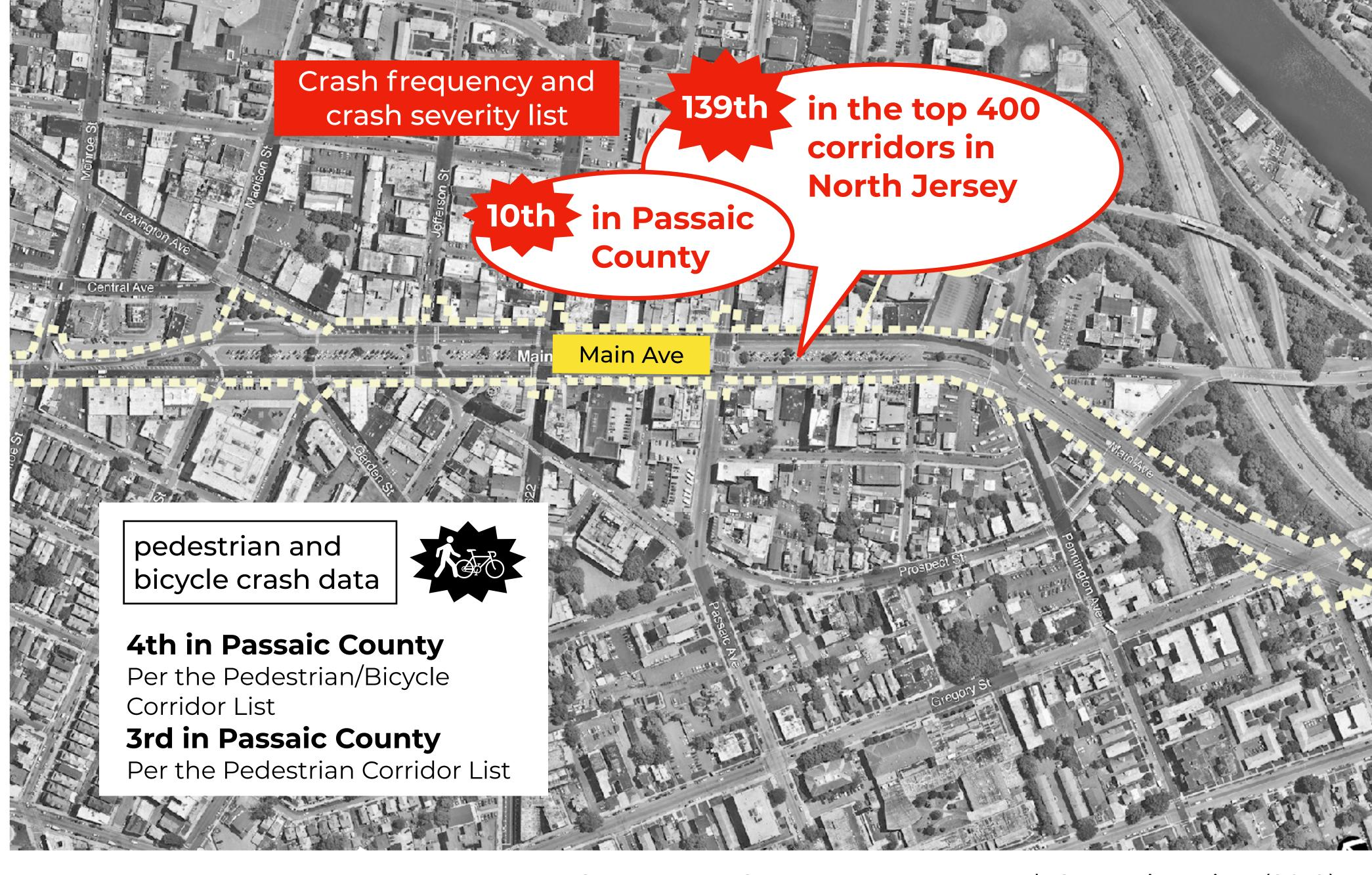


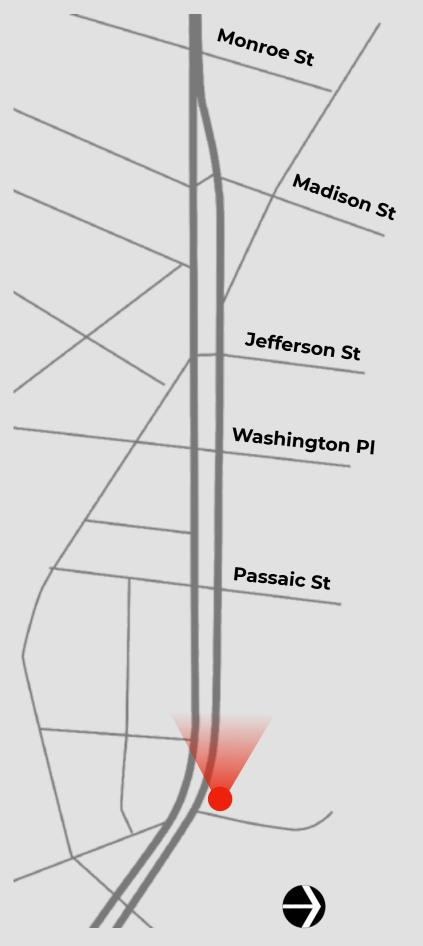


Crash Statistics

MAIN AVE **PIC**







MAIN AVE PIC

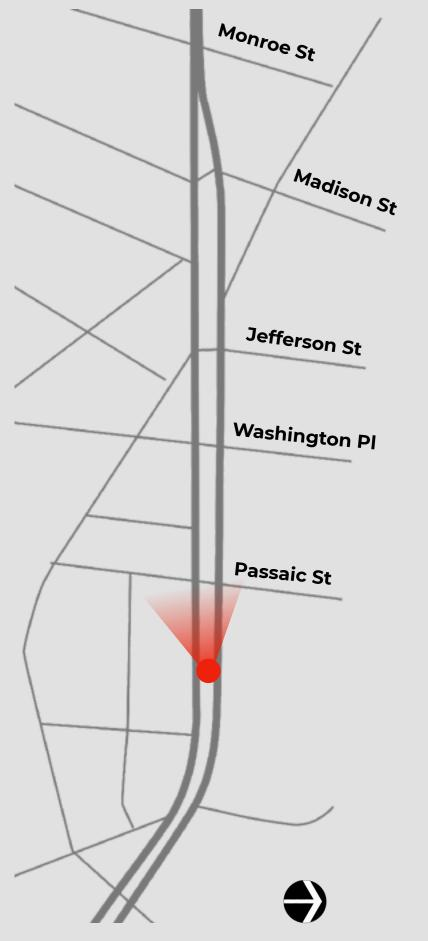









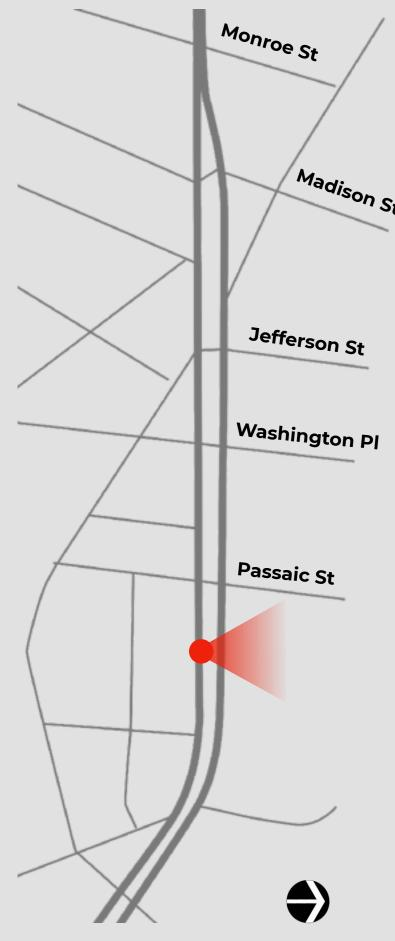




MAIN AVE PIC








MAIN AVE PIC










MAIN AVE PIC

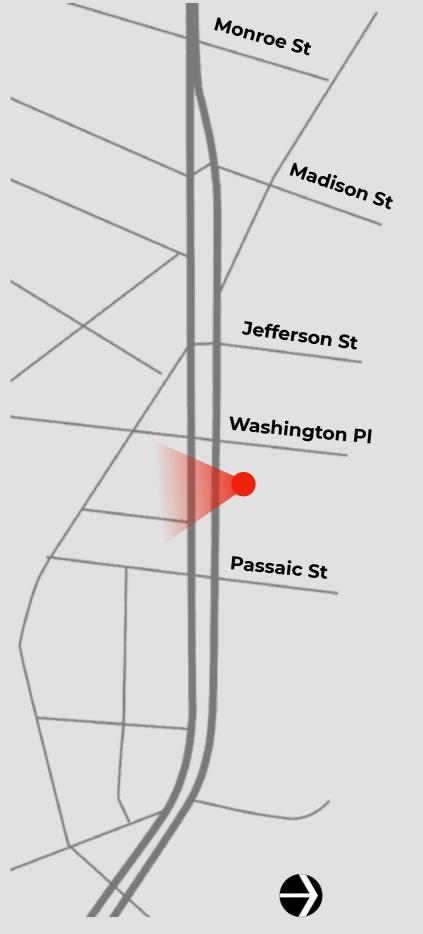












MAIN AVE PIC













MAIN AVE PIC

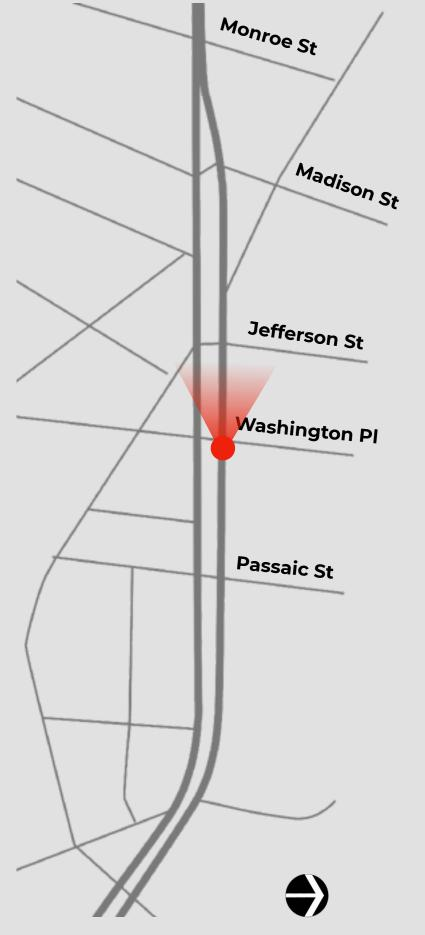












MAIN AVE PIC

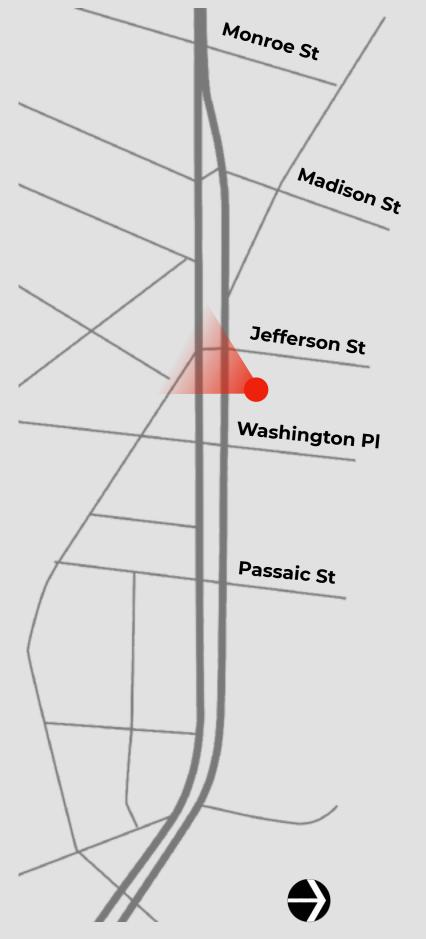












MAIN AVE PIC

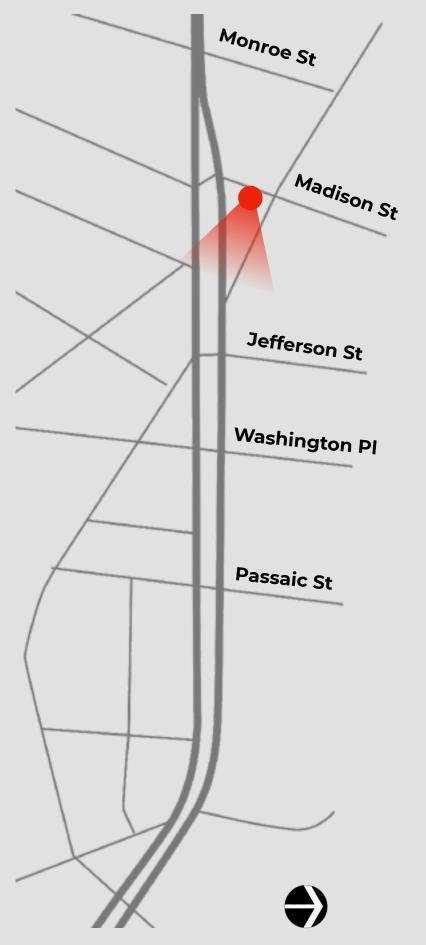












MAIN AVE PIC

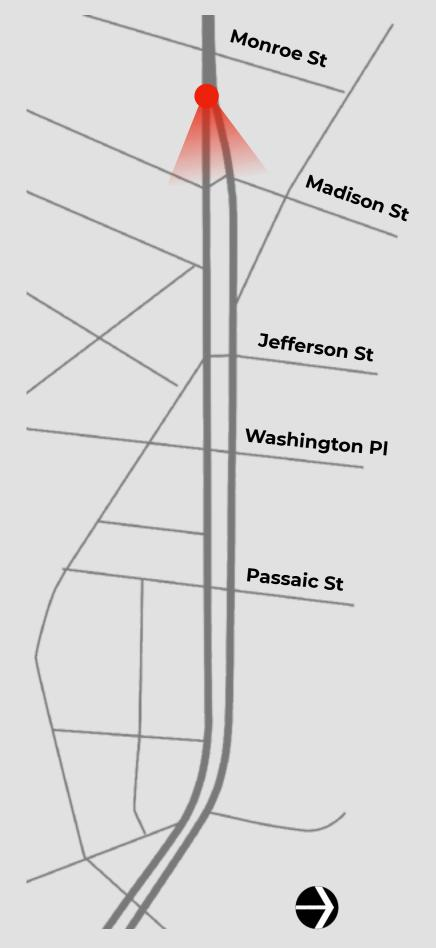












MAIN AVE PIC

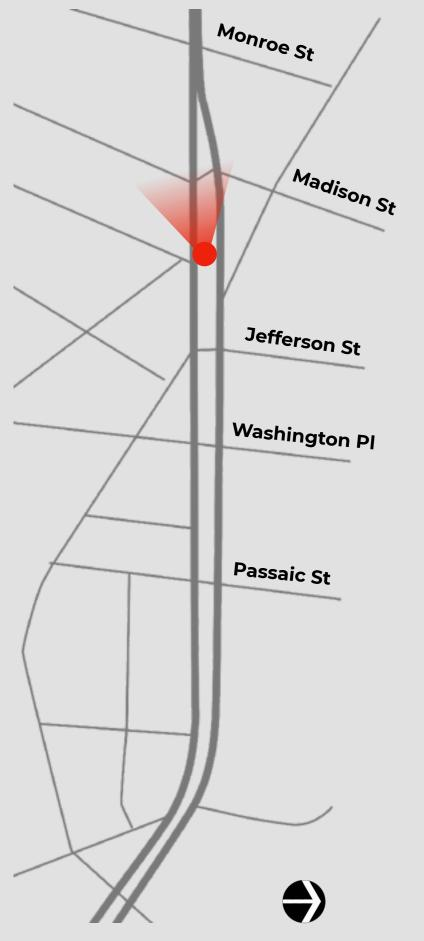













MAIN AVE PIC

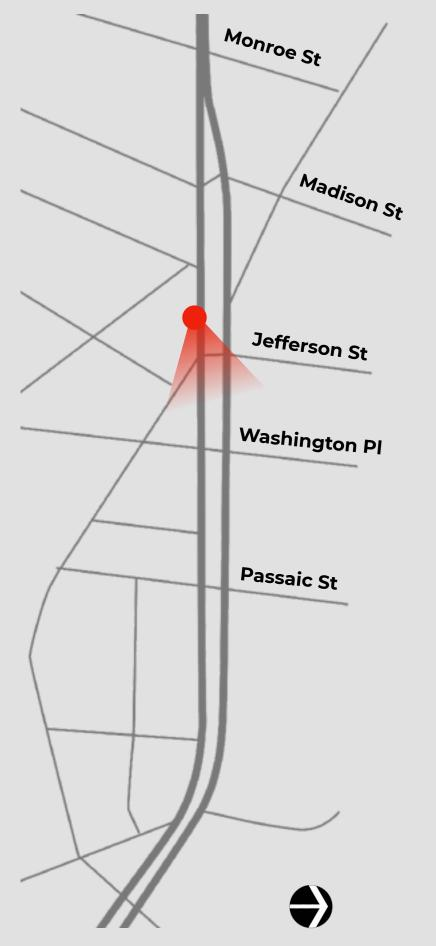













MAIN AVE PIC














MAIN AVE PIC













MAIN AVE PIC

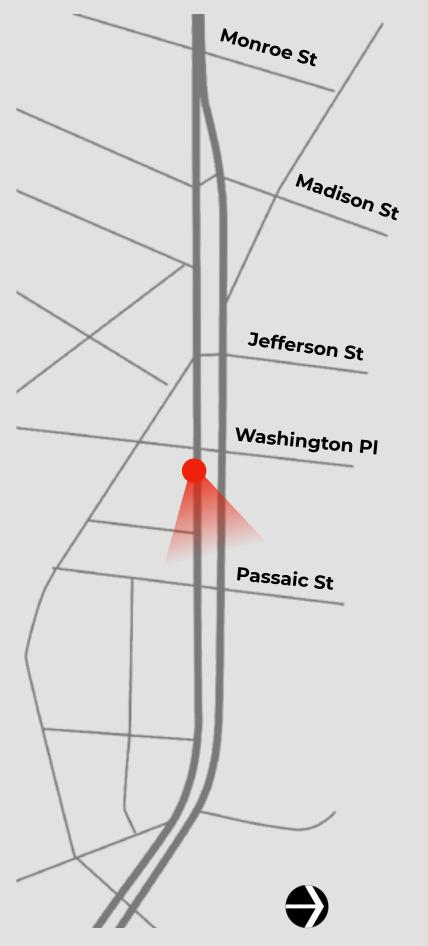












MAIN AVE PIC













MAIN AVE PIC









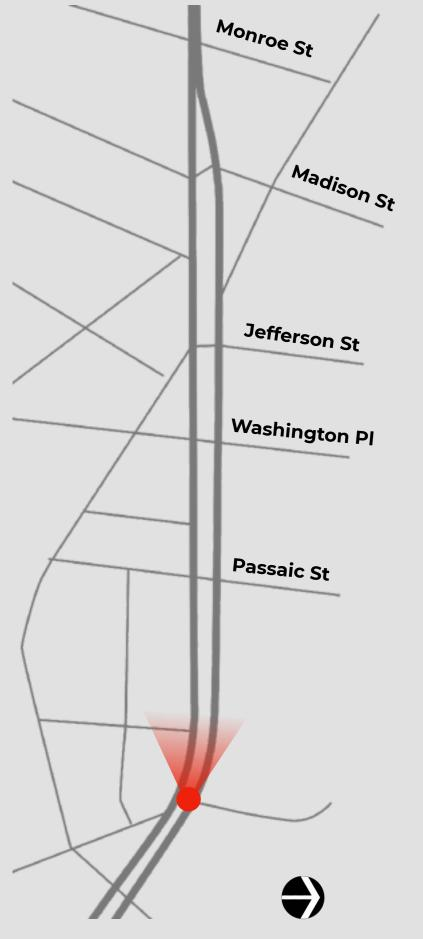




MAIN AVE PIC







MAIN AVE PIC











NEXT STEPS

Public Information Center Meeting

Purpose & Need

We Want Your Feedback

Information obtained from you during today's meeting will be used to develop the Purpose and Need Statement which is a critical component to this project.

Project Purpose

To define the transportation problem

Project Need

Provides data to support the purpose and justify the project.

Public Outreach

Data Collection

Environmental Resources



Purpose & Need



Conceptual **Alternative Selection**

MAIN AVE PIC







NEXT STEPS

Public Information Center Meeting

For more information, please visit the website at MainAvePassaic.com

MAIN AVE **PIC**

PASSAIC, NJ



Next Steps

1. Public Information Center Meeting#1

Today! Tell us what you love about Main Avenue and your ideas for its redesign!


2. Demonstration Project

Join us for a "pop-up" demonstration in Spring 2020 (location and date TBD)*

3. Public Information Center Meeting#2

Review alternatives showing redesigns of Main Avenue and share your thoughts in Spring 2020 (location and date TBD)

Demonstration Project



*The examples below show temporary installations or 'pop-up' demonstration projects depicting potential design ideas. The purpose is to actually demonstrate the kinds of improvements that can ultimately be constructed.